

Appendix 5: Borough of Garwood

This appendix is part of the 2015 Union County Hazard Mitigation Plan (HMP) update, and includes only jurisdiction-specific information about the Borough of Garwood, which is one of the 20 municipalities within Union County that is participating in the plan update. Union County led the planning process and outreach for this update. For a detailed description of the planning process and the public outreach efforts for this update, see Section 2 of the 2015 HMP.

1. Planning Process and Participation

The County formed a Steering Committee, which was responsible for key decisions during the plan update. This committee sent a letter to the Mayor of each municipality within the County. The Mayors and local officials selected a single individual to represent the town in the broader process. This person was the point of contact for the plan update, but worked with other municipal employees, consultants, volunteers, and other stakeholders throughout the planning process. This collection of participants, considered the local planning committee, is listed below. The committee was responsible for various decisions that informed the development of this appendix, including: prioritizing the natural hazards that can affect the community, reviewing and prioritizing the mitigation actions that are included in Table 5-1, and informing community leaders about the status of the County mitigation plan update, including this appendix

The Borough of Garwood Planning Committee evaluated and identified the hazards of concern, completed the request for information (RFI), reviewed the plan documents and vulnerability assessment, and worked collectively to update the mitigation strategy. In order to complete the update process, the Borough of Garwood attended the kickoff meeting held by Princeton Hydro in May 2014. To further the plan development, the Planning Committee met with the Consultant to review the plan documents and revise the mitigation strategy in a workshop format on February 22nd 2015. Local ordinances, site plan requirements, emergency procedures and response plans, and stormwater management plans were reviewed for integration into this plan update. As the plan was developed, the Planning Committee reviewed all of the drafts and provided input on this individual appendix.

Name	Title	Organization	Role in Process	
Emmit R. Garner, Jr.	Emergency Management Coordinator	Borough of Garwood	Point of Contact	
Michael Tharaldsen	Fire Chief	Borough of Garwood	Fire and Rescue	
Bruce Underhill	Chief of Police	Borough of Garwood	Law Enforcement	
Frederick W. Corbitt	Superintendent of Public Works	Borough of Garwood	Public Works	
Patricia Quattrocchi	Mayor	Borough of Garwood	Chief Executive	
Megan Avallone	Health Officer	Borough of Garwood	Public Health	
Donald R. Guarriello	Borough Engineer	Borough of Garwood	Damage Assessment	
Eugene Kobliska, Sr.	Captain	Garwood First Aid Squad	Emergency Medical Services	

Table 5-1 Borough of Garwood Planning Committee Members



2. Community Profile

The Township of Garwood has a total area of 0.664 square miles and is located between Cranford and Westfield in Union County, New Jersey. As of the 2010 Census, the population was estimated at 4,521.¹ This was an 8.9% increase from the 2000 Census population, which was estimated at 4,153.²

John Maxwell, former president of the Central Railway of New Jersey, purchased land that was the "Garwood Land and Improvement Company" in the 1890's.³Garwood's history includes the development of local industries, including Hercules Tubeworks, Thatcher Furnace, and the Aeolian, Weber Piano and Pianola Company factory, situated alongside the railroad tracks. Later the factory site became a paper mill, and the railroad service continued on with a station on the NJ Transit Raritan Valley line serving the Borough.⁴

The Borough of Garwood was originally a neighborhood of Cranford and Westfield, but seceded on March 19, 1903.⁵ Garwood follows a Borough system of government, having an elected mayor and six council members elected at large. The mayor serves a four-year term and council members serve staggered three year terms so that two members conclude terms in each year.

2.1 Land Use and Development

Garwood is a densely developed community, with nearly 97 percent of its 0.64 square miles of land area classified as urban/developed. Over 82 percent of the parcels within Garwood are classified as residential, based on tax assessment data. Between 2004 and 2012, 25 building permits were issued for residential homes within the Borough. This is 1.67 percent of the total building permits issued for Union County during this time period. Fifty-four (54) percent of these permits were for 1- and 2-family homes. Garwood has a population density of 6603 people per square mile. The 2010 census estimates that 37 percent of the housing within the Borough was renter-occupied, higher than the County average of 30.5 percent renter-occupied properties.

¹ Borough of Garwood New Jersey. *Demographics*. <u>http://garwood.org/index.asp?SEC=EDC95279-B9BA-463F-9B4C-54DD51D4FD7C&Type=B_BASIC</u> Retrieved 9/10/14.

² U.S. Dept. of Commerce, Bureau of the Census. Garwood. <u>http://censtats.census.gov/data/NJ/1603425800.pdf</u>. Retrieved 10/10/14.

³ Garwood New Jersey. History of Garwood. <u>http://garwoodnj.com/history.htm</u> Retrieved 10/10/14.

⁴ Borough of Garwood New Jersey. Historical Maps and Photos. <u>http://garwood.org/index.asp?SEC=FA8413CD-7159-4B44-9620-6B9870813F17&Type=B_BASIC</u> Retrieved 10/10/14.

⁵ Borough of Garwood New Jersey. The Evolution of Garwood. <u>http://garwood.org/index.asp?SEC=041145C1-74BA-4B5E-98B6-379A56E31A0C&Type=B_BASIC</u>. Retrieved 10/10/14.



 Table 5-2

 Land Use/Land Cover Trends (NJDEP GIS, 2007)

Land Cover Class	2002 (acres)	2007 (acres)	Percent Change	Percent of Total Land ⁶
Agriculture				
Barren Land	3.56	0.00	-100.00%	0.00%
Forest	13.64	13.00	-4.70%	3.13%
Urban	398.76	402.96	1.05%	96.88%
Water				
Wetlands				

Figure 5-1 Land Use/Land Cover Map Borough of Garwood



⁶ Uses the 2007 land cover values



3 Hazard Identification and Risk Assessment

This section of the Roselle Park mitigation plan appendix describes the natural hazards and risks that can affect the community. It should be noted that -- in accordance with FEMA requirements -- only the hazards with aspects that are unique to the community (versus the County as a whole) are included in detail in this appendix.

3.1 Background and Hazard Rankings

Like all the other jurisdictions in Union County, the Borough of Garwood is potentially subject to the effects of all the hazards that are considered in this mitigation plan. However, the majority of these hazards have minimal impacts on the area, and are discussed in detail in the County part of the mitigation plan. FEMA mitigation planning guidance requires that County mitigation plans include a risk assessment section that "assess[es] each jurisdiction's risks where there vary from the risks facing the entire planning area" (44CFR 201.6 (c) (2) (iii). Because the Union County HMP update includes separate appendices for each jurisdiction, this requirement is met in the appendices, while risks that affect the entire County uniformly are discussed in the County part of the HMP.

One of the first steps in developing jurisdictional appendices was for participating municipalities to review and prioritize the hazards that can affect them. This was done based on how often a hazard has occurred, how significant effects have been in the past, the difficulty and cost of recovering from such events. Jurisdictions ranked the list of hazards as either high, medium, low, or no concern.

Table 5-3 shows Garwood's hazard rankings. The level of discussion and detail about specific hazards in this section are based on these rankings. Hazards that are ranked *high* include the most detail, and to the extent possible include probabilistic assessments of risk, i.e. likely future damages in the community based on the likelihood of occurrence. Hazards that are ranked *medium* have less detail and may in some cases refer to the main part of the county mitigation plan; they usually do not have probabilistic risk assessments, although potential future losses

Table 5-3 Borough of Garwood Hazard			
Identification and Prioritization			
Hazard Flood	Priority Med		
High wind – tornado	Med		
Ice storm	Med		
Severe storm – winter weather	Med		
Straight-line winds	Med		
Dam failure	Low		
Drought	Low		
Earthquake / Geological	Low		
Erosion	Low		
Extreme temperature – cold	Low		
Extreme temperature – heat	Low		
Hail	Low		
Hazmat release – fixed site	Low		
Hazmat release – transportation	Low		
Landslide (non-seismic)	Low		
Severe storm – lightning	Low		
Storm surge	Low		
Wildfire	Low		
*Only the hazards ranked			

medium are analyzed in this appendix



are discussed based on best available data. Hazards ranked *low* and *none* are not addressed in this jurisdictional appendix because they are discussed in the County part of the HMP, and there are no significant differences in risk between the County and the municipality.

3.2 Flood Hazard

3.2.1 Type, Location and Extent

As shown in Figure 5-2 below, Garwood Borough has one significant Special Flood Hazard Area (100year floodplain). It is related to Garwood Brook, a tributary to Rahway River, which crosses the central part of the jurisdiction in a generally west-east direction. The only other, relatively small SFHA (of 500year flooding) is in the extreme north part of the jurisdiction, where floodplain of Gallows Hill Road Branch (otherwise in Town if Westfield) crosses over the municipal boundary and extends the 500-year flood hazard. Both streams are tributaries to Rahway River that flows to the east of the community. There are not very many NFIP insurance claims in general (37 total, including a singular repetitive loss property).

There are not significant concentrations of NFIP insurance claims in Garwood Borough, but the most claims are located in the central/eastern part of the community, along the Garwood Brook, in the area along Willow, Myrtle, and Spruce Avenues, between Center and New Streets. The number of flood insurance claims (37) and the average amount of the claims (\$11,411) in Garwood Borough suggests a moderate level of vulnerability to floods in this community, in terms of both the numbers of claims versus the overall number of parcels (1,524) and the presumed severity of flooding based on the claims amounts.

One of the best resources for determining flood risk in a jurisdiction is Flood Insurance Rate Maps (FIRMs), which are produced by FEMA. The FIRM is the official map of a community on which FEMA has delineated both the special flood hazard areas (1% annual chance of flooding) and the risk premium zones applicable to the jurisdiction. The effective FIRM date for Union County is September 20th, 2006. An enhanced version of the FIRM is shown in Figure 5-2.

Current FEMA guidance uses the term extent as analogous to potential severity. Compared to most other jurisdictions in Union County, Garwood Borough has a relatively small to medium area of floodplain. Although it is difficult to deduce potential severity accurately, it is safe to assume that the extent of flooding in Garwood is moderate; in more severe events such as tropical cyclones and nor'easters some areas can expect to have significant flooding along the Garwood Brook, especially given the fact that the present SFHA is a function of low lying terrain in its lower reach and hydraulic constriction of the culverts below Raritan Valley NJ Transit railroad and Route 28



Figure 5-2 Effective FIRM Borough of Garwood

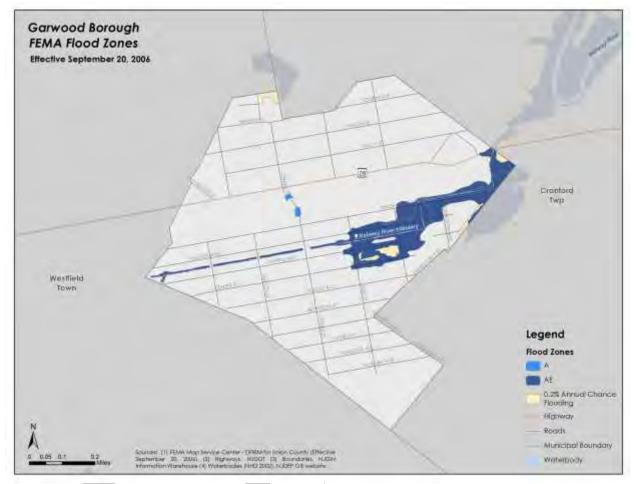


Table 5-4 shows the number of parcels in Garwood Borough with at least 60% of their area in the 100year (1% annual) and 500-year (0.2% annual) floodplain. Although these figures offer some insight into the flood hazard in this jurisdiction, they are not particularly reliable as a risk indicator because in many cases structures and infrastructure (where the risk-producing impacts occur) are not located in the specific areas that are in the floodplain.

Table 5-4
Flood-prone Properties

Flood hazard area	Number of Parcels
100-year (1%) floodplain	90
500-year (0.2%) floodplain	11



3.2.2 Previous Occurrences and the Probability of Future Floods

5.2.2 TIEVIOUS	OCCUIR
Table 5-5 NFIP Policies and	Claims
Number of Parcels:	
Garwood:	1,524
Union County:	199,489
Number of Policies	
Garwood:	79
Union County:	6,055
Number of Claims:	
Garwood:	37
Union County:	5,560
Total Paid Claims	
Garwood:	\$423,320
Union County: \$9	6,782,279
Repetitive Loss Pro	perties:
Garwood:	1
Union County:	729
Total Building	
Garwood:	\$138,548
Union County: \$1	.6,597,500
Total Contents	
Garwood:	\$79,994
Union County: \$	3,787,671
Number of Claims	
Garwood:	4
Union County:	2,115
Average Claim	
Garwood:	54,636
Union County:	\$9,891

Minor flooding occurs in Garwood Borough at least annually, although the severity of these frequent events is minimal. As discussed in the main (County) section of the mitigation plan, more significant events like tropical cyclones and nor-easters occur every few years (section citation to main plan), and can result in significant flooding. Notwithstanding the potential effects of climate change on weather patterns, the Borough can probably expect to experience some level of flooding every year or two, with more significant events happening every five to ten years on average. The main (County) part of this HMP discusses past occurrences in detail, and that history and statistics are generally the same as for Garwood.

3.2.3 Flood Impacts and Vulnerability to Flooding

As discussed elsewhere, flood impacts in Garwood Borough are relatively moderate based on various metrics such as NFIP claims, FEMA PA Program Project Worksheets, and the known history of flooding. There is no significant history of flood damage to critical facilities or populations in the jurisdiction.

As expected, the most frequent and serious damages appear to be related to structures that are well within the boundaries of the floodplain, i.e. close to the stream center line or in vicinity of non-transitional change of stream bed and flow direction.. As shown in Figure 5-2, this community has a singular NFIP repetitive loss property

Community vulnerabilities to flooding include some exposure to yard and basement inundation, particularly in the floodplain area in the east-central part of the jurisdiction, as discussed above. This is related to "backwater" and overbank flooding from the constricted channelized bed of Garwood Brook, which has two sudden 90 degree turns that most probably overflow the banks even for the moderate storm events. In addition more lasting hydraulic conveyance and bank stabilization projects, he jurisdiction can somewhat alleviate the existing problems with keeping up with maintenance and debris clearance.



September 2015



3.2.4 National Flood Insurance Program and Repetitive Loss Properties

To provide a sense of the flood risk in a community it is also beneficial to summarize the policies in force and claims statistics from the National Flood Insurance Program (NFIP). The U.S. Congress established the NFIP with the passage of the National Flood Insurance Act of 1968. The NFIP is a Federal program enabling property owners in participating communities to purchase insurance as a protection against flood losses in exchange for State and community floodplain management regulations that reduce future flood damages. Participation in the NFIP is based on an agreement between communities and the Federal Government. If a community adopts and enforces a floodplain management ordinance to reduce future flood risk to new construction in floodplains, the federal government will make flood insurance available within the community as a financial protection against flood losses. Garwood Borough has been a member of the NFIP since 1977.

FEMA NFIP statistics indicate that as of February 2014, federal flood insurance policies were in-force on 79 properties in Garwood Borough. This represents a dollar value of property and contents coverage totalling \$20,956,900. Between 1977 and 2014, there have been a total of 37 NFIP insurance claims in Garwood Borough with a total claims value of \$423,320.⁷ Table 5-5 compares the number of policies inforce and paid claims in the jurisdiction. The Table shows that Garwood Borough comprises 1.3% of the NFIP policies in-force in Union County.

Garwood Borough is not presently a member of the Community Rating System (CRS), a voluntary program for communities participating in the NFIP. The CRS is a voluntary incentive program that recognizes and encourages community floodplain management activities that exceed the minimum NFIP requirements. For CRS participating communities, flood insurance premium rates are discounted in increments of 5% based on creditable activities.8 CRS communities are ranked between 1 and 10, with Class 1 communities receiving a 45% premium discount.

It should be noted that NFIP claims are not a direct or completely accurate proxy for flood risk in a community. The data does not include flood damages to structures that had no flood insurance. Also, in some cases, structures or contents may have been underinsured. The NFIP claims data also does not include any damages to public facilities, which may be insured via other means (such as self insurance or non-FEMA policies); such damages may also be addressed through other federal programs such as FEMA's Public Assistance Program. Figure 5-3 shows all NFIP claims in Garwood Borough between 1977 and 2014.

FEMA requires a discussion of NFIP Repetitive Loss and Severe Repetitive flood loss statistics in hazard mitigation plans. The NFIP defines repetitive loss properties as those with two or more claims of more than \$1,000 each during any rolling ten-year period.

The flood risk assessment method is based on analysis of NFIP data on repetitive flood loss properties The NFIP defines repetitive loss (RL) properties as those that have received at least two NFIP insurance

⁷ FEMA – Policy and Claim Statistics for Flood Insurance

⁸ FEMA – Community Rating System (CRS).



payments of more than \$1,000 each in any rolling ten-year period. As of February 2014, Union County had 707 such properties based on a query of the FEMA BureauNet NFIP interface. Of this total, a single property was located within Garwood. Table 5-5 provides a comparison of the residential repetitive loss claims for Union County and Garwood Borough.

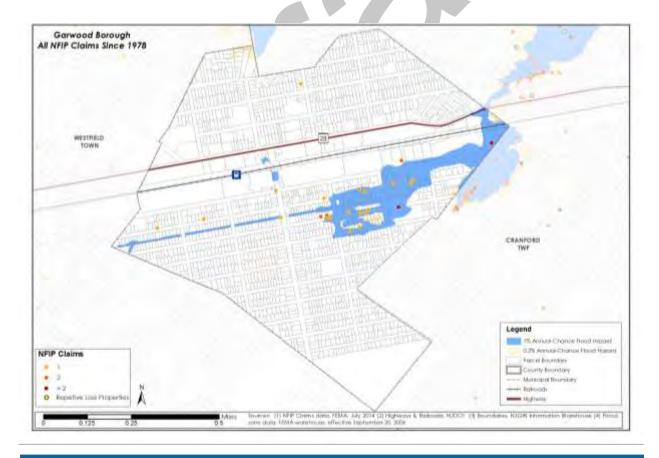
3.2.5 Flood Risk to Repetitive Loss Properties in Garwood

As of February 2014, the Garwood Borough had one NFIP severe repetitive flood loss property. Data for this property is insufficient to perform a meaningful risk assessment.

3.2.6 Flood Risk to Severe Repetitive Loss Properties in Garwood

The definition of Severe Repetitive Flood Loss is included in the County portion of this mitigation plan. As of February 2014, Garwood Borough had had one NFIP severe repetitive flood loss property. Data for this property is insufficient to perform a meaningful risk assessment.

Figure 5-3 NFIP Claims in Borough of Garwood





3.3 Tornados

3.3.1 Type, Location, and Extent

Tornado risks are discussed in detail in Section 4 of the County portion of this mitigation plan. There are no significant differences in the type, location or extent of this hazard between the County and Garwood Borough, and there are no aspects of the hazard that are unique to this jurisdiction.

3.3.2 Previous Occurrences and the Probability of Future Occurrences

Previous occurrences of the tornado hazard are discussed in detail in the County portion of this hazard mitigation plan (see Section 4), and for reasons of brevity are not repeated here. There are no meaningful differences between the County as a whole versus Garwood Borough with regard to occurrences or the future probability of this hazard.

3.3.3 Tornado Impacts and Vulnerabilities to the Hazard

Because of the size of the sample area and the nature of the built environment, tornado impacts in Garwood Borough are substantially similar to the County as a whole. The most significant potential impacts from this hazard are damage to structures (and to a lesser degree, infrastructure), injuries and deaths. The results of the risk assessment are shown in Table 5-6 below. The figures were calculated using the FEMA Benefit-Cost Analysis software Version 5.0, which incorporates statistical probabilities of tornadoes in by State and County, and uses historical data and algorithms to calculate direct damages, injuries and deaths expected from tornados in this area.

Horizon	Direct Damage	Injuries	Deaths
Annual risk	\$33,010	\$32,052	\$103,845
50-year risk	\$455,542	\$442,314	\$1,433,056
100-year risk	\$471,057	\$457,378	\$1,481,862

Table 5-6 Tornado Risks, Garwood Borough Annual, 50- and 100-year Planning Horizons


3.4 Straight Line Wind Hazard

3.4.1 Type, Location, and Extent

The high wind – straight-line wind hazard (including type, location and extent) is uniform across Union County, and is discussed in detail in the County portion of this mitigation plan (see Section 4). For reasons of brevity these details are not repeated here. There are no wind hazards that are unique to Garwood Borough.

3.4.2 Previous Occurrences and the Probability of Future Occurrences

Previously occurrences and the probability of future events are the same for Garwood Borough as for Union County. Refer to Section 4 for that information at a County level.



3.4.2 Straight Line Wind Impacts and Vulnerabilities to the Hazard

Garwood Borough is a typical residential community, predominated by balloon-frame and unreinforced masonry residential structures, the majority of which have gable or hip roofs. As discussed in the County part of the plan, wind profiles in this area of the country indicate a relatively low potential for severe events, and adequate construction techniques and building codes have generally sufficed to keep risks low.

There are two main sources of potential wind damage in such communities: (1) structural damage to residential and non-residential buildings, and (2) power losses, mainly due to trees falling on aboveground lines. There are established methodologies for completing general risk assessments for these hazards. These are explained in detail in the County portion of the plan (see Section 4). Table 5-7 below summarizes annual straight-line wind risks and cumulative risks over 50- and 100-year planning horizons in Garwood Borough. Risks are in seven discreet categories: building damages, contents damages, inventory loss, relocation costs, business income lost, rental income lost and wages lost.

Occupancy Class	Total SF	Total Annualized Damages	50-year Risk	100-year Risk
Residential	2,338,438	\$46,576	\$642,801	\$664,599
Commercial	765,174	\$9,274	\$127,986	\$132,326
Industrial	556,648	\$7,222	\$99,666	\$103,046
Agricultural	10,393	\$127	\$1,748	\$1,807
Religious	36,400	\$468	\$6,456	\$6,675
Government	11,481	\$324	\$4,477	\$4,629
Education	27,400	\$288	\$3,976	\$4,111
Total	3,745,934	\$64,279	\$887,111	\$917,193

 Table 5-7: Straight-line Wind Risks for Range of Loss Types,

 Township of Cranford

 Annualized and 50- and 100-year Planning Horizons

The next table shows power loss risks in Garwood Borough, again annualized and for 50- and 100-year planning horizons. The methodology for these calculations (and additional jurisdiction-level data) can be found in Section 4 of the County plan.

Table 5-6: Power Loss Horizons

Period	Risk Value
Annual	\$46,779
50-year planning horizon	\$645,585
100-year planning horizon	\$667,501



3.5 Winter Weather Hazards – Extreme Cold, Severe Weather, Ice Storm

3.5.1 Type, Location, and Extent

Because the hazards severe storm – winter weather, ice storms and extreme temperatures – cold are closely related, they are combined in this subsection of the appendix. Severe storms and winter weather risks are discussed in detail in Section 4 of the County portion of this mitigation plan. There are no significant differences in the type, location or extent of this hazard between the County and Garwood Borough, and there are no aspects of the hazard that are unique to this jurisdiction.

3.5.2 Previous Occurrences and the Probability of Future Occurrences

Previous occurrences of the severe storm-winter weather/ice storm/extreme temperature - cold hazards are discussed in detail in the County portion of this hazard mitigation plan (see Section 4), and for reasons of brevity are not repeated here. There are no meaningful differences between the County as a whole versus Garwood Borough with regard to occurrences or the future probability of these hazards.

3.5.3 Winter Weather Impacts and Vulnerabilities to the Hazard

The impacts from these three hazards in Garwood Borough are substantially similar to the County as a whole, and include lost productivity, traffic accidents, downed trees (and related power losses), medical events (such as heart attacks), and hypothermia (which rarely causes any significant or long-term problems). The community has no unique or pronounced vulnerabilities to these hazards. Like most established communities, over time Garwood Borough has adapted its systems and infrastructure to minimize the effects of cold weather and associated meteorological effects. In rare cases, buildings may experience structural problems due to snow loads, and public or private infrastructure may fail due to freezing. However, these problems are usually minor and are addressed by private citizens (through their own work, or via insurance proceeds) or by the government in the case of infrastructure.

Perhaps the most significant potential impacts of winter weather are traffic accidents (with related injuries and fatalities), and power losses from ice and downed trees. For the most part, damage to vehicles is addressed via private insurance, records of which are proprietary. However, there are national statistics regarding injuries and deaths related to such weather. Local values for injuries and deaths can be deduced from national statistics. Figures for Garwood Borough are displayed in the table below. Refer to the County portion of this mitigation plan for source citations and an explanation of the methodology.

An additional source of risk from cold and winter weather is hypothermia deaths. Although the risk from this hazard is relatively small, it can nevertheless be calculated by deduction from national statistics. Annual deaths nationwide were obtained from a U.S. Centers for Disease Control report (National Health Statistics Reports, Deaths Attributed to Heat, Cold and Other Weather Events in the United States, 2006-2010).



Table 5-9
Winter Storm-related Risks (traffic injuries and fatalities),
Borough of Garwood
50- and 100-year Planning Horizons

	Injuries (combined)	Deaths
Snow/sleet	\$580,423	\$65,914
Icy pavement	\$451,574	\$49,714
Snow/sleet	\$435,265	\$43,800
Total annual risk (all hazards)	\$1,467,262	\$159,427
50-year risk	\$20,248,213	\$2,200,094
100-year risk	\$20,937,826	\$2,275,024

Table 5-10 Risks from Hypothermia Garwood Borough Annually and 50- and 100-year Planning Horizons

2010 Population	% of US	Annual Death \$	50-year Horizon	100-year Horizon
4,226	0.0013%	\$114,033	\$1,573,658	\$1,627,254



3.6 Critical and Public Facilities

The Borough of Garwood does not have any critical and public facilities in the Special Flood Hazard Area. The Borough reports no facilities have experienced losses from natural hazards in recent history.

	Building Assessment				
Facility	Address	Value	Square Footage		
Washington Sch.	500 East St.	\$413,200	5,747		
St. Anne's Sch.	320 Second Ave.	\$1,248,800	16,843		
Mun. Bldg. & Police H.Q.	403 South Ave.	\$369,700	6,489		
Garwood Station		\$0	2,422		
Fire Headquarters	415 South Avenue	\$233,100	5,156		
Lincoln School	400 Second Ave.	\$1,393,800	31,221		



4. Borough of Garwood Mitigation Strategy

This section contains hazard mitigation goals, objectives, and action items for the Borough of Garwood. The goals are similar to the goals outlined in the County plan, but the objectives are adjusted for the jurisdiction. The definitions for these terms can be found in Section 6 of the Union County Plan Update.

4.1 Goals

- Goal 1: Improve LOCAL KNOWLEDGE about the potential impacts of hazards, and the identification of specific measures that can be taken to reduce their impacts
- Goal 2: Improve DATA COLLECTION, USE, AND SHARING to reduce the impacts of hazards
- Goal 3: Improve CAPABILITIES, COORDINATION, AND OPPORTUNITIES to plan and implement risk reduction projects, programs, and activities
- Goal 4: Pursue a range of **MITIGATION OPPORTUNITIES**, including addressing NFIP repetitive and severe repetitive loss properties, and reducing risk to public properties and infrastructure

4.2 Objectives

- Objective 1.A: Increase risk awareness among officials and citizens.
- Objective 1.B: Maintain and improve jurisdiction-level awareness regarding funding opportunities for mitigation, including that provided by FEMA and other federal and State agencies.
- Objective 2.A: Improve the availability and accuracy of risk- and mitigation-related data at the local level, as the basis for planning and development of risk-reduction activities.
- Objective 2.B: Ensure that government officials and local practitioners have accurate and current information about best practices for hazard mitigation planning, project identification, and implementation.
- Objective 2.C: Develop and maintain detailed data about critical facilities, as the basis for risk assessment and development of mitigation options.
- Objective 3.A: Continue support of hazard mitigation planning, project identification, and implementation at the municipal level.
- Objective 3.B: Continue close coordination with the County in a range of risk-related areas, such as FEMA programs, mitigation planning, development of hazard mitigation projects, etc.
- Objective 3.C: Increase property owner participation in the National Flood Insurance Program.
- Objective 3.D: Implement activities to improve the community's CRS rating.
- Objective 3.E: Work towards increasing the integration of mitigation principles and activities in a range of local regulations, plans, ordinances and activities.
- Objective 3.F: Maintain and improve coordination with surrounding communities with regard to understanding and reducing risks.
- Objective 4.A: Facilitate development and timely submittal of project applications meeting state and federal guidelines for funding (1) for RL and SRL properties and (2) for hardening/retrofitting infrastructure that is at the highest risk.
- Objective 4.B: Maintain and enhance local planning and regulatory standards related to future development and investments.



4.3 Mitigation Strategy

The tables below list prioritized mitigation projects and actions identified by the Borough of Garwood.

4.3.1 Existing Mitigation Actions

Mitigation Action, Program, or Project	Hazard	Priority	Implementation Mechanism	Responsible Party	Target Start Date	Project Duration	Estimated Cost	Current Status
Conduct all-hazards public education and outreach program for hazard mitigation and preparedness.	All	High	Emergency Management	OEM Coordinator, in coordination with SCOEM		One Year	Staff Time	

4.3.2 New Mitigation Actions

Mitigation Action, Program, or Project	Hazard	Priority	Implementation Mechanism	Responsible Party	Target Start Date	Project Duration	Estimated Cost
The Borough is pursuing generators for multiple critical facilities to use as warming/cooling stations and maintain critical Borough operations.	All	High	Capital Improvement	OEM		1-2 years	200,000- 575,000 each



4.4 Capability Assessment

4.4.1 Planning and Regulatory

Tool	Borough Has (y/n)		
Zoning Ordinance	Y		
Subdivision Ordinance	Y		
Flood Damage Prevention Ordinance (per NFIP)	Y		
Special Purpose Ordinances (e.g. wetlands, critical or sensitive areas)	Y – State reqs		
Stormwater Management Plan/Ordinance	Y		
Comprehensive Plan / Master Plan	Y		
Capital Improvements Plan	Y		
Site Plan Review Requirements	Y		
Habitat Conservation Plan	N		
Economic Development Plan	N		
Local EOP			
Continuity of Operations Plan			
Post Disaster Recovery Plan or Ordinance	N		
Wildfire Protection Plan	N		
Real Estate Disclosure req.	N		
Other (e.g. steep slope ordinance, local waterfront revitalization plan)	Y – Steep Slopes		
Freeboard	N		
Cumulative Substantial Damages	N		
Shoreline Management Plan	NA		

5.2 Communication and Emergency Response

	Does the Borough have this (y/n)
Outdoor warning system	N
Nixle	N
Auto-Dialer/Reverse 911/Emailer	Y
Social Media	Y
Website Updates	Y
Other Emergency Communications	N
Mutual Aid Agreements	Y
Emergency Operations Center	Y
Evacuation Vehicles	Y
Swift-water rescue	N
Shallow water boats	N



4.4.2 Staff/Personnel

	Does this Borough have this expertise on staff?
Staff with expertise or training in benefit/cost analysis	Ν
Grant Writer(s)	N –in house
Emergency Manager	Y Coordinator
Professionals trained in conducting damage assessments	Y – Code Official
Scientist familiar with natural hazards in the municipality.	Ν
Personnel skilled or trained in "GIS" applications	Υ
Surveyor(s)	Ν
NFIP Floodplain Administrator	Y – Engineer
Planner(s) or Engineer(s) with knowledge of land development and land management practices	Y
Engineer(s) or Professional(s) trained in construction practices related to buildings and/or infrastructure	Y
4.4.3 Fiscal Capabilities	
Fiscal Machanism	Does the Borough have this canability?

4.4.3 Fiscal Capabilities

Fiscal Mechanism	Does the Borough have this capability?	
Community development Block Grants (CDBG)	N	
Capital Improvements Project Funding	Y	
Authority to Levy Taxes for specific purposes	Y	
User fees for water, sewer, gas or electric service	Y	
Impact Fees for homebuyers or developers of new development/homes	Not for mitigation purposes	
Incur debt through general obligation bonds	Y	
Incur debt through special tax bonds	N	
Incur debt through private activity bonds	Ν	
Withhold public expenditures in hazard-prone areas mitigation grant programs	Ν	



5. Plan Maintenance and Adoption

5.1 Plan Maintenance

The Borough of Garwood will review this Appendix of the County's hazard mitigation plan appendix each year and give the County's HMP Coordinator an annual progress report. The Office of Emergency Management Coordinator is responsible for convening the LPC, initiating the plan review, and submitting the annual progress report. The LPC may use worksheets #1 and #3 in the FEMA 386-4 guidance document, to facilitate the review and progress report. FEMA guidance worksheets are provided in Appendix G. Local progress reports shall be provided to the County HMP Coordinator at least two weeks prior to the annual plan review meeting.

Additionally, the LPC will convene and review the plan when major hazard events impact the jurisdiction, potentially yielding opportunities for mitigation grant funding, or when new information suggests that plan elements do not accurately reflect the community's risk or its mitigation priorities.

If necessary, the Borough Engineer will convene a meeting of the LPC to review and approve all changes. The Borough retains the discretion to implement minor changes to the document without formal procedures involving the Borough Council subject to local policies and regulations.

In addition to the annual progress report, the Borough of Garwood will provide Union County with a copy of the written notice of any changes to the jurisdictional appendix at the time such changes are implemented.

The LPC shall document, as needed and appropriate:

- Hazard events and losses in Garwood and the effects that mitigation actions have had on impacts and losses,
- Progress on the implementation of mitigation actions, including efforts to obtain outside funding for projects,
- Any obstacles or impediments to the implementation of actions,
- Additional mitigation actions believed to be appropriate and feasible,
- All public and stakeholder input and comment on the Plan that has been received by the Borough.
- Copies of any grant applications filed on behalf of the Borough

5.1.2 Continued Public Input

The Borough of Garwood is committed to incorporating public input into its ongoing hazard mitigation planning. The public will have an opportunity to comment on the Plan prior to any changes and during the 5-year plan update. The annual progress reports will be posted on the County mitigation website in addition to the adopted Plan.



All public comments and input on the plan will be recorded and addressed, as appropriate. Opportunity to comment on the plan will be provided directly through the County's website. Public comments can also be submitted in writing to the County's HMP Coordinator. All public comments shall be addressed to: Union County Office of Emergency Management c/o All Hazards Pre-disaster Mitigation Plan Coordinator 300 North Ave East, Westfield, NJ 07090.

The Borough of Garwood's LPC shall ensure that:

- Copies of the latest approved Plan are available for review at Borough Hall along with instructions to facilitate public input and comment on the Plan.
- Public notices are made as appropriate to inform the public of the availability of the Plan, particularly during Plan update cycles.
- For minor changes to this appendix, the Borough of Garwood will post a notice on the Borough's website and invite the public to review and comment.
- For major changes involving Borough Council approval, the Borough will use its standard public notice procedures inviting the public to review the document and provide feedback.

5.2 Plan Adoption

On [insert date] Union County submitted the initial draft of the 2015 Plan Update to NJOEM for review and comment. After addressing NJOEM comments in the document, the HMP was resubmitted for final consideration and approval by NJOEM and FEMA. FEMA approved the plan on [insert date], and the Plan update was forwarded to the Union County Board of Chosen Freeholders for adoption, which occurred on [insert date].

The Borough Council approved the plan on [insert date]. The Borough's resolution for adoption and the County's adoption resolution are provided as Appendix E of the 2015 HMP update. Following adoption, the plan update was resubmitted to FEMA for final approval, which occurred on [insert date]. The FEMA approval letter is included as Appendix D.